Deep in the Driftless Exploring the Iowa's Trout Streams




Bloody Run Creek













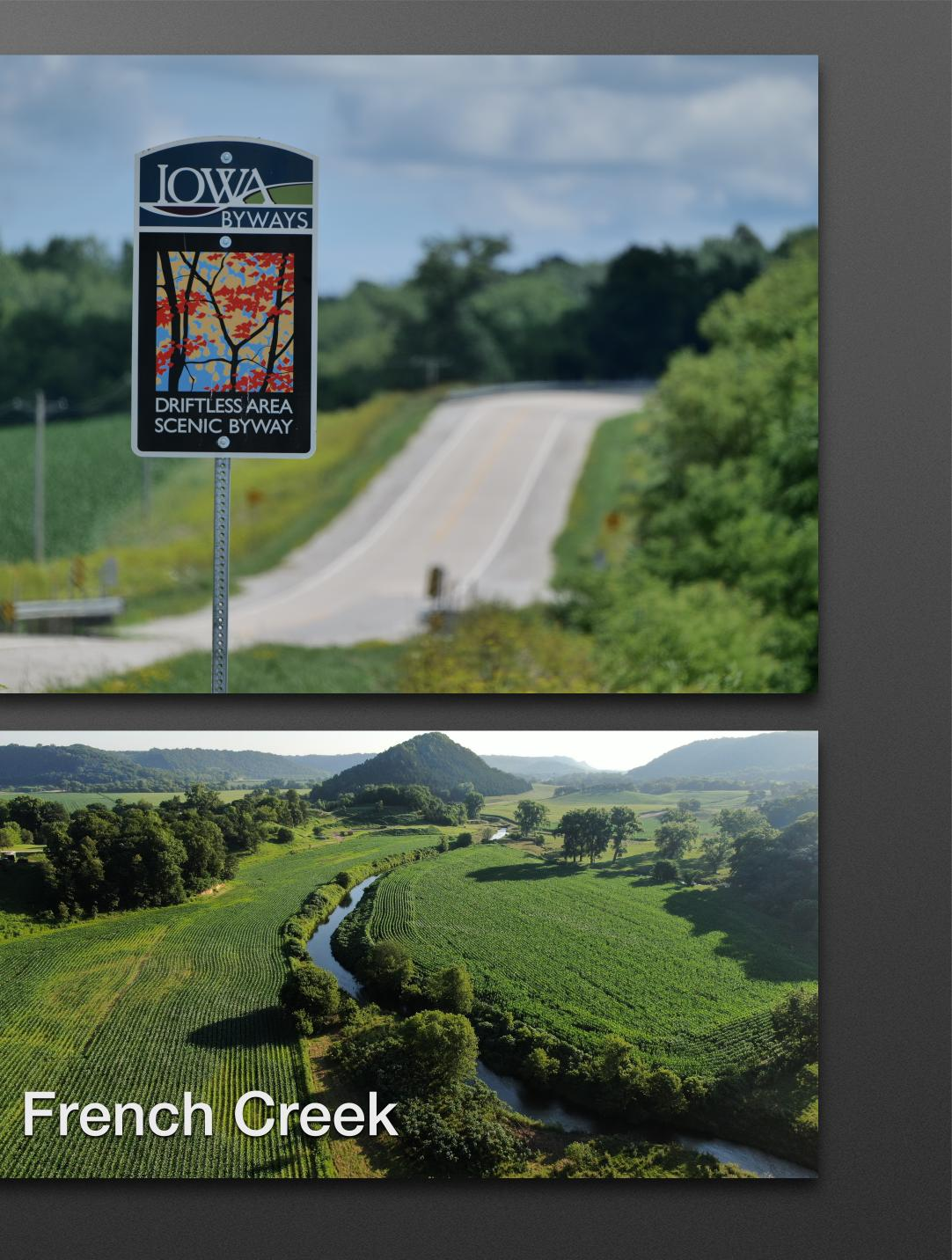












• 24,000 Square Miles



- 24,000 Square Miles
- Missed by the last glacial ice advances



- 24,000 Square Miles
- Missed by the last glacial ice advances
- Characterized by karst topography



- 24,000 Square Miles
- Missed by the last glacial ice advances
- Characterized by karst topography
- Elevation ranges from 603 to 1719 feet
 ASL



- 24,000 Square Miles
- Missed by the last glacial ice advances
- Characterized by karst topography
- Elevation ranges from 603 to 1719 feet ASL
- Over 14,000 miles of trout streams



- 24,000 Square Miles
- Missed by the last glacial ice advances
- Characterized by karst topography
- Elevation ranges from 603 to 1719 feet ASL
- Over 14,000 miles of trout streams
- Highest concentration of limestone spring creeks in the world



Year-round Season



- Year-round Season
- More than 50 streams with public access and naturally reproducing wild trout populations



- Year-round Season
- More than 50 streams with public access and naturally reproducing wild trout populations
- Native wild brook trout



- Year-round Season
- More than 50 streams with public access and naturally reproducing wild trout populations
- Native wild brook trout
- More than 300,000 catchable-sized rainbow trout stocked each year

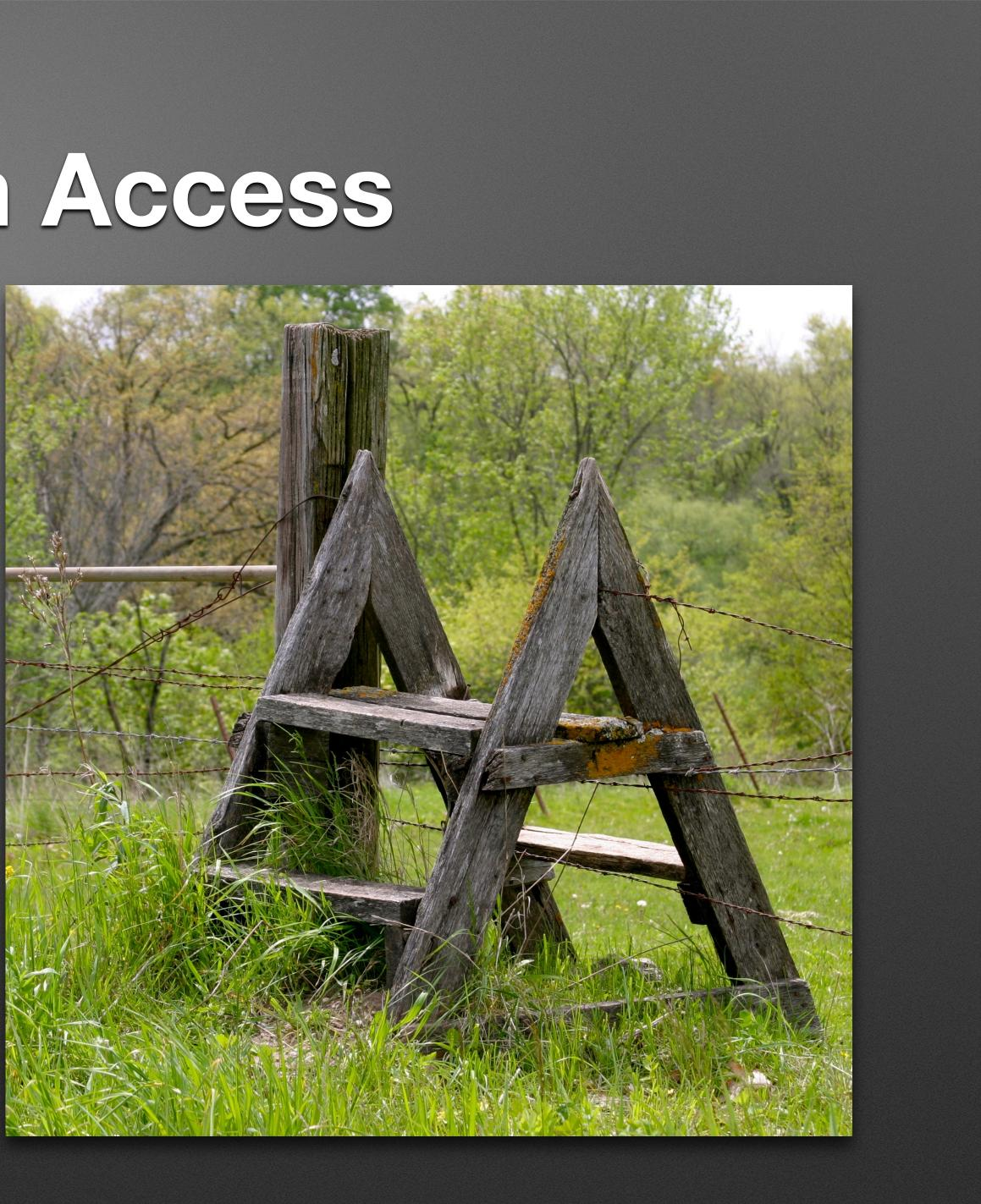


- Year-round Season
- More than 50 streams with public access and naturally reproducing wild trout populations
- Native wild brook trout
- More than 300,000 catchable-sized rainbow trout stocked each year
- Streams with brown trout have populations that range from 500 to 2,000 trout per mile (similar to or exceeding Wisconsin's TPM)



Iowa Stream Access

- Public Lands
 - State Parks
 - State Forests
 - Wildlife Management Areas (WMA)
 - Primitive camping permitted
- Private Land with Public Access
 - Handshake Agreement
 - Permanent Conservation Easement



Popular Iowa Streams

- North & South Bear
- Waterloo Creek
- French Creek
- Bloody Run
- Sny Magill
- Bankston Creek (Middle Fk Little Maquoketa River
- "The Mills"
- Richmond Springs (Fenchel Creek)
- Spring Branch Creek





Lesser-Known Gems

- Patterson Creek
- South Pine Creek
- Ensign Hollow
- White Pine Hollow
- Bear Creek (Bixby State Preserve)
- Coldwater Creek
- Pine Spring Creek (Seed Savers Heritage Farm)









Upper Iowa River











Mississippi River at Lansing, Iowa



Echo Valley State Park

Waterloo Creek









Bev, the affable owner of this iconic store and the nearby campground and rental cabins. Highlandville stands near the junction of North and South Bear creeks, two of the most popular and productive blue-ribbon trout streams in Iowa.

We head east from Highlandville, following South Bear Creek past the confluence of North Bear, navigating the gravel roads to the top of another high ridge topped with a cluster of farm silos and then back down a steep grade leading to a quiet gravel lane and a pair of old stone gates that once marked the entrance to private property, but now leads to an Iowa Department of Natural Resources (DNR) fishing access parking area. The property, formerly Girl Scout Camp Tahigwa, was purchased by the Iowa Natural Heritage Foundation in 2017 and then transferred to the DNR. It includes nearly a mile of outstanding trout stream.

"We haven't really promoted the acquisition," Brian Malaise, DNR hatchery biologist at the Decorah fish hatchery told us a few days earlier. "There's still work to do on that property and Covid-19 has slowed us down." That work includes removing the few remaining structures on the property.

We park and hike in a quarter mile to an abandoned iron bridge that predates the Girl Scout camp tenure, when a public road ran through the property. The wood planking is rotting away now, and the streamside weeds have grown tall. This once-mani-

EXPLORING THE MYSTIQUE OF THE DRIFTLESS AREA



The Driftless Area has wild and holdover brown trout, some of which get quite large. The

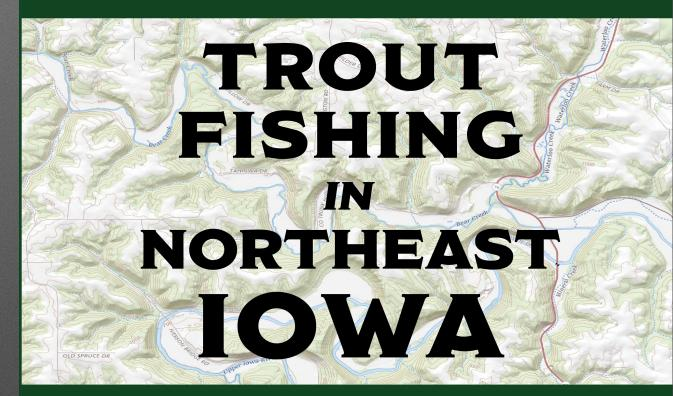


Shameless self-promotion...


- Descriptions of more than 60 streams
- A section on tackle and techniques
- Easy-to-read hatch charts
- Interactive maps developed in cooperation with TroutRoutes app
- Most thorough and informative guidebook available on Iowa Driftless
- Available at fly shops and troutrunpress.com



Interactive Maps Powered by **2 TroutRoutes**



A Guide to the Streams and Rivers of Iowa's Driftless Area



Scan Me!


Interactive Maps

- Challenge to keep maps up to date
- Collaboration with TroutRoutes
- Ground-breaking patent-pending process links QR codes with each map to real-time interactive maps on TroutRoutes app

Groundbreaking Collaboration With TroutRoutes®



A Guide to the Streams and Rivers of Iowa's Driftless Area





TroutRoute

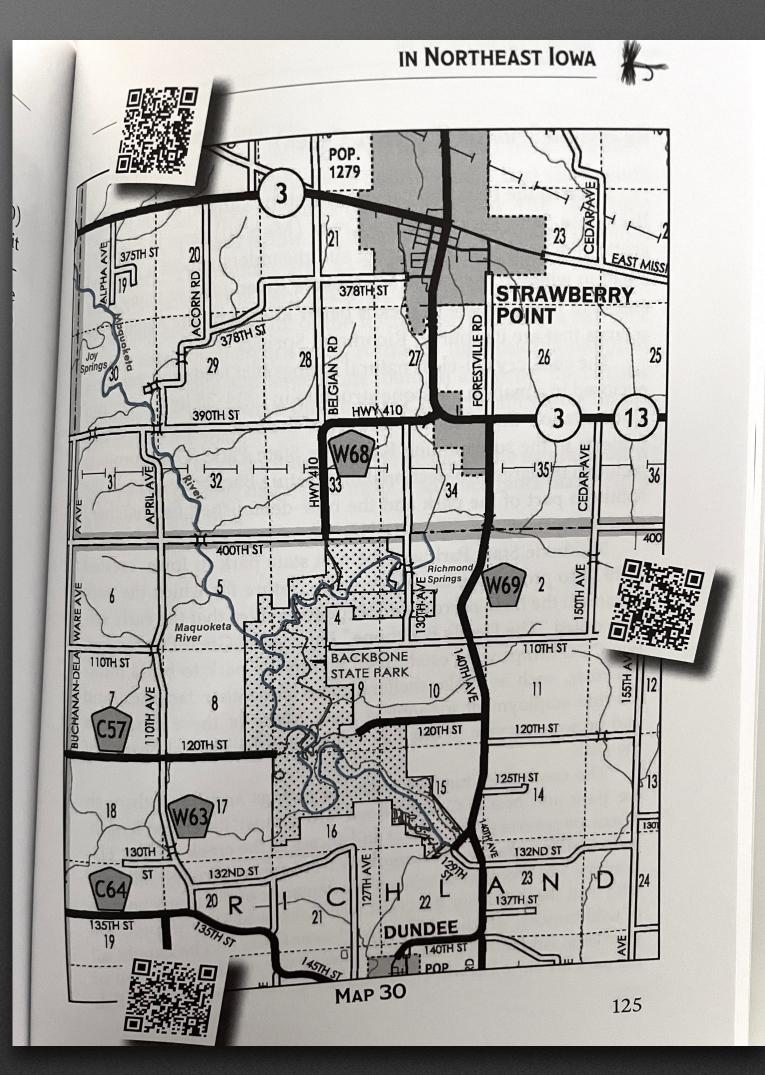


www.troutrunpress.com

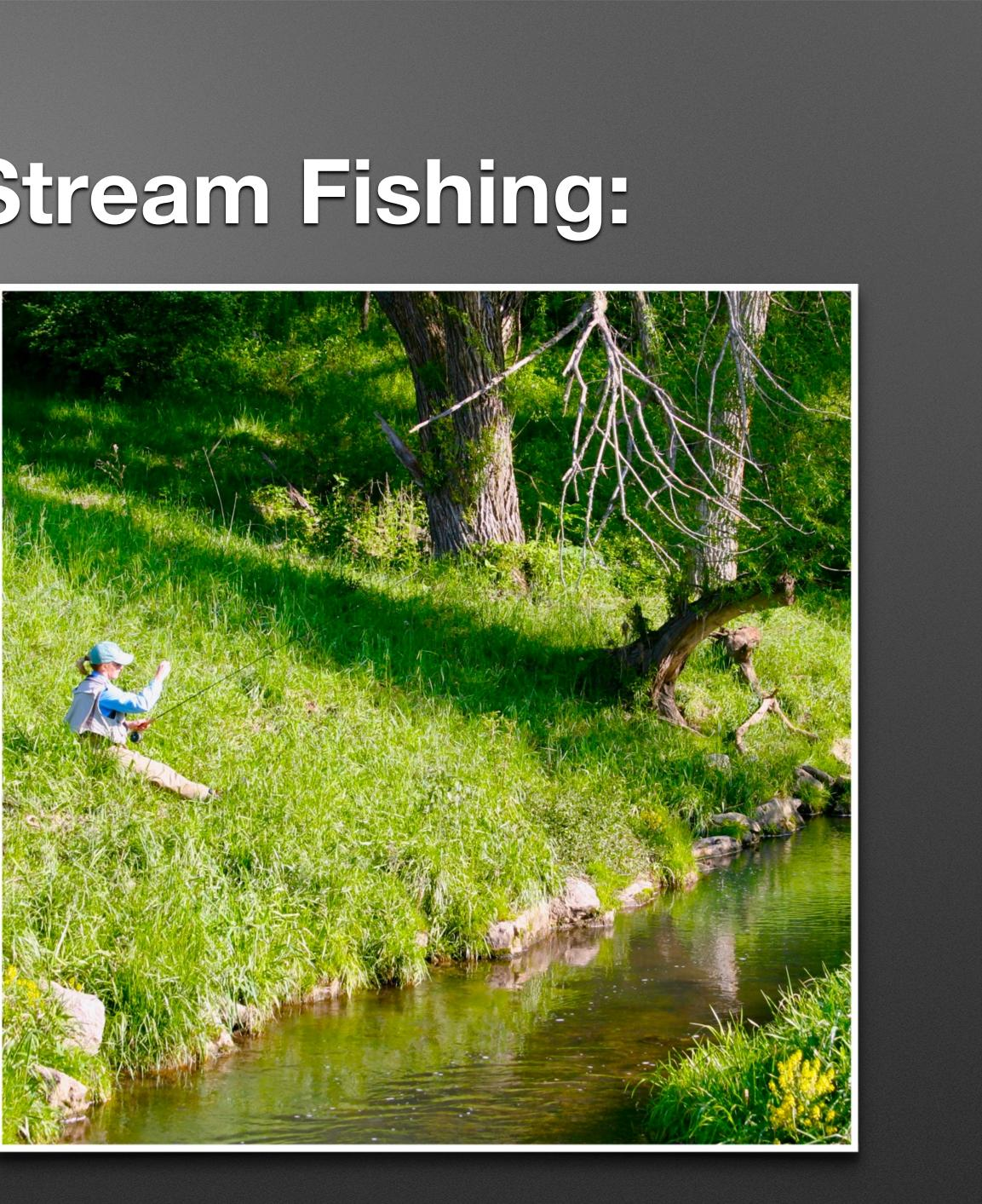


Interactive Maps

- Challenge to keep maps up to date
- Collaboration with TroutRoutes
- Ground-breaking patent-pending process links QR codes with each map to real-time interactive maps on TroutRoutes app
- Simply scan the QR code for:
 - Turn-By-Turn Directions
 - Access
 - Easements
 - Parking
 - Regulations
 - Trout species



1. Approach With Care.




Approach With Care.
 Blend In...





1. Approach With Care. 2. Blend In... (well, there are always exceptions...)





- 1. Approach With Care.
- 2. Blend In.
- 3. Seek the Shade.





- 1. Approach With Care.
- 2. Blend In.
- 3. Seek the Shade.
- 4. Stay off the Beaten Path.





- 1. Approach With Care.
- 2. Blend In.
- 3. Seek the Shade.
- 4. Stay off the Beaten Path.
- 5. Change Your Habits.





- 1. Approach With Care.
- 2. Blend In.
- 3. Seek the Shade.
- 4. Stay off the Beaten Path.
- 5. Change Your Habits.
- 6. Fish Fine & Far Off.





- 1. Approach With Care.
- 2. Blend In.
- 3. Seek the Shade.
- 4. Stay off the Beaten Path.
- 5. Change Your Habits.
- 6. Fish Fine & Far Off.
- 7. Try Terrestrials All Year.






- 1. Approach With Care.
- 2. Blend In.
- 3. Seek the Shade.
- 4. Stay off the Beaten Path.
- 5. Change Your Habits.
- 6. Fish Fine & Far Off.
- 7. Try Terrestrials All Year.
- 8. Don't Come In Out of the Rain



- 1. Approach With Care.
- 2. Blend In.
- 3. Seek the Shade.
- 4. Stay off the Beaten Path.
- 5. Change Your Habits.
- 6. Fish Fine & Far Off.
- 7. Try Terrestrials All Year.
- 8. Don't Come In Out of the Rain
- 9. Do a Little Bird Watching.





- 1. Approach With Care.
- 2. Blend In.
- 3. Seek the Shade.
- 4. Stay off the Beaten Path.
- 5. Change Your Habits.
- 6. Fish Fine & Far Off.
- 7. Try Terrestrials All Year.
- 8. Don't Come In Out of the Rain
- 9. Do a Little Bird Watching.
- 10. Practice Your Casting!







Thank you! Let's go fishing in lowa!

